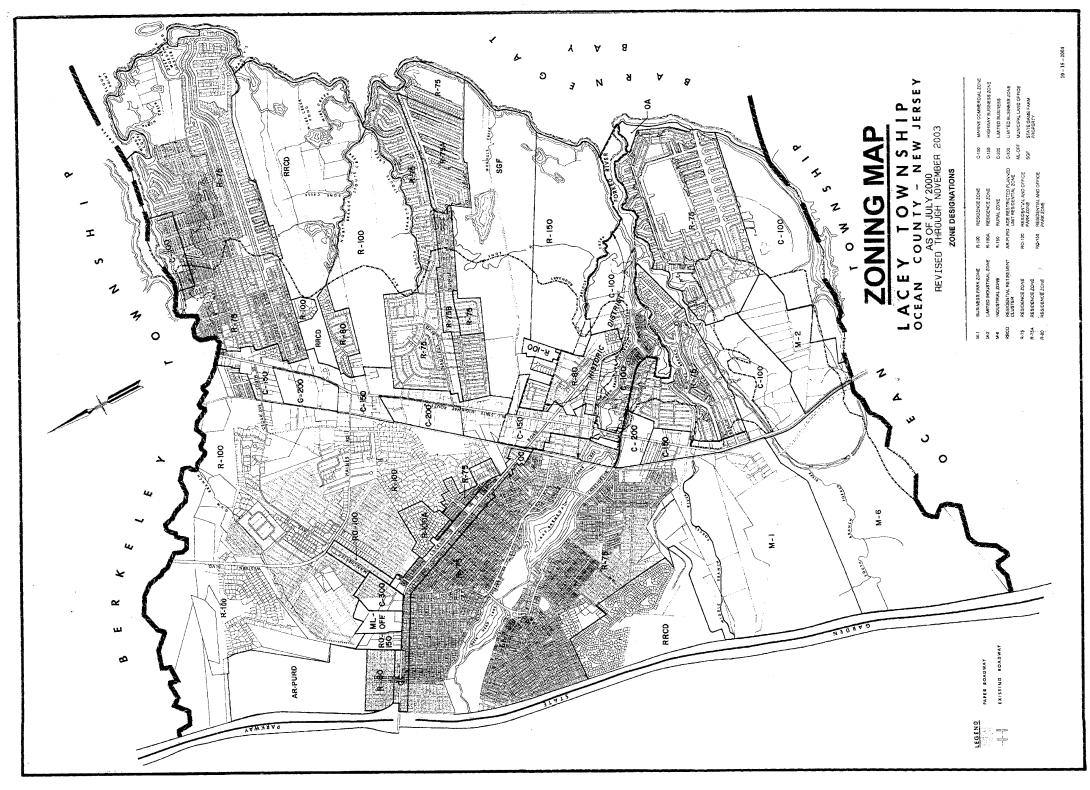
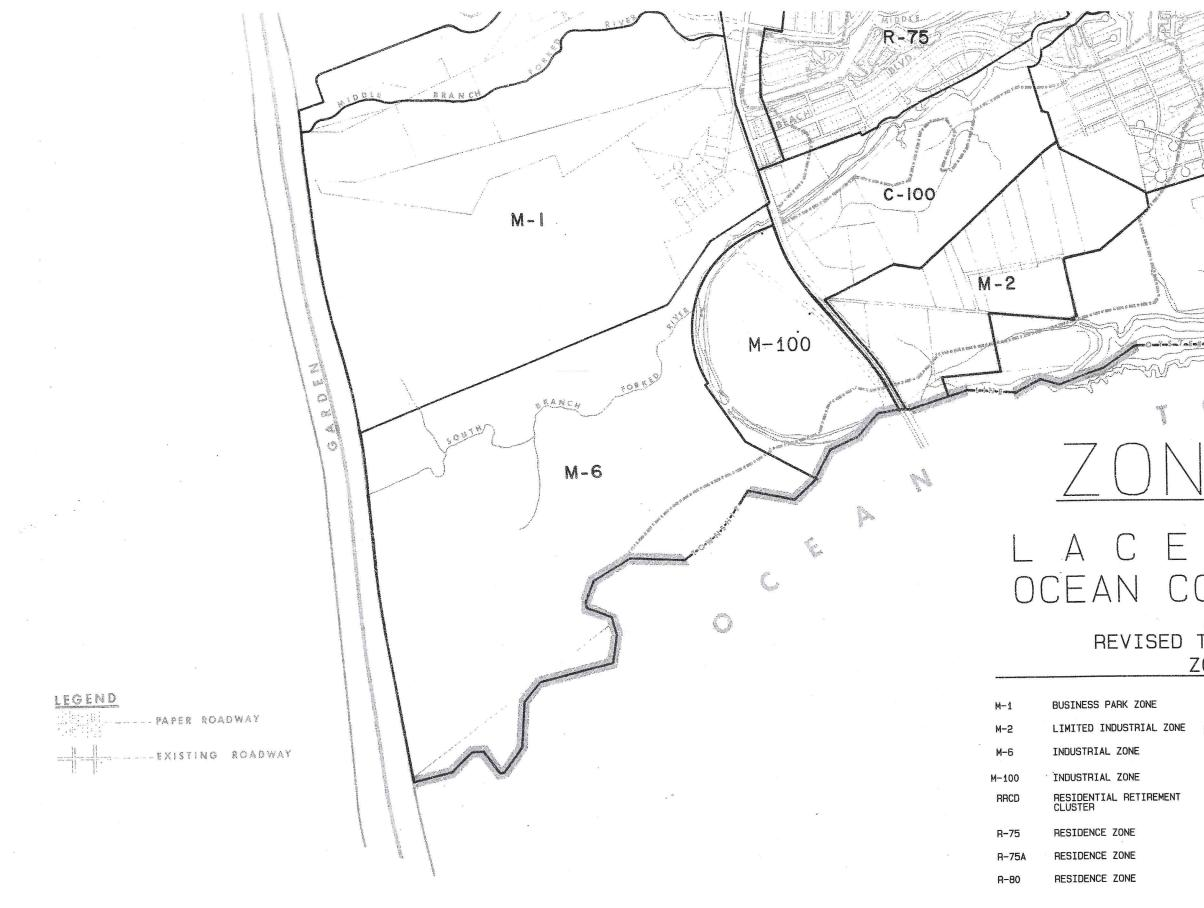
335 Schedule B





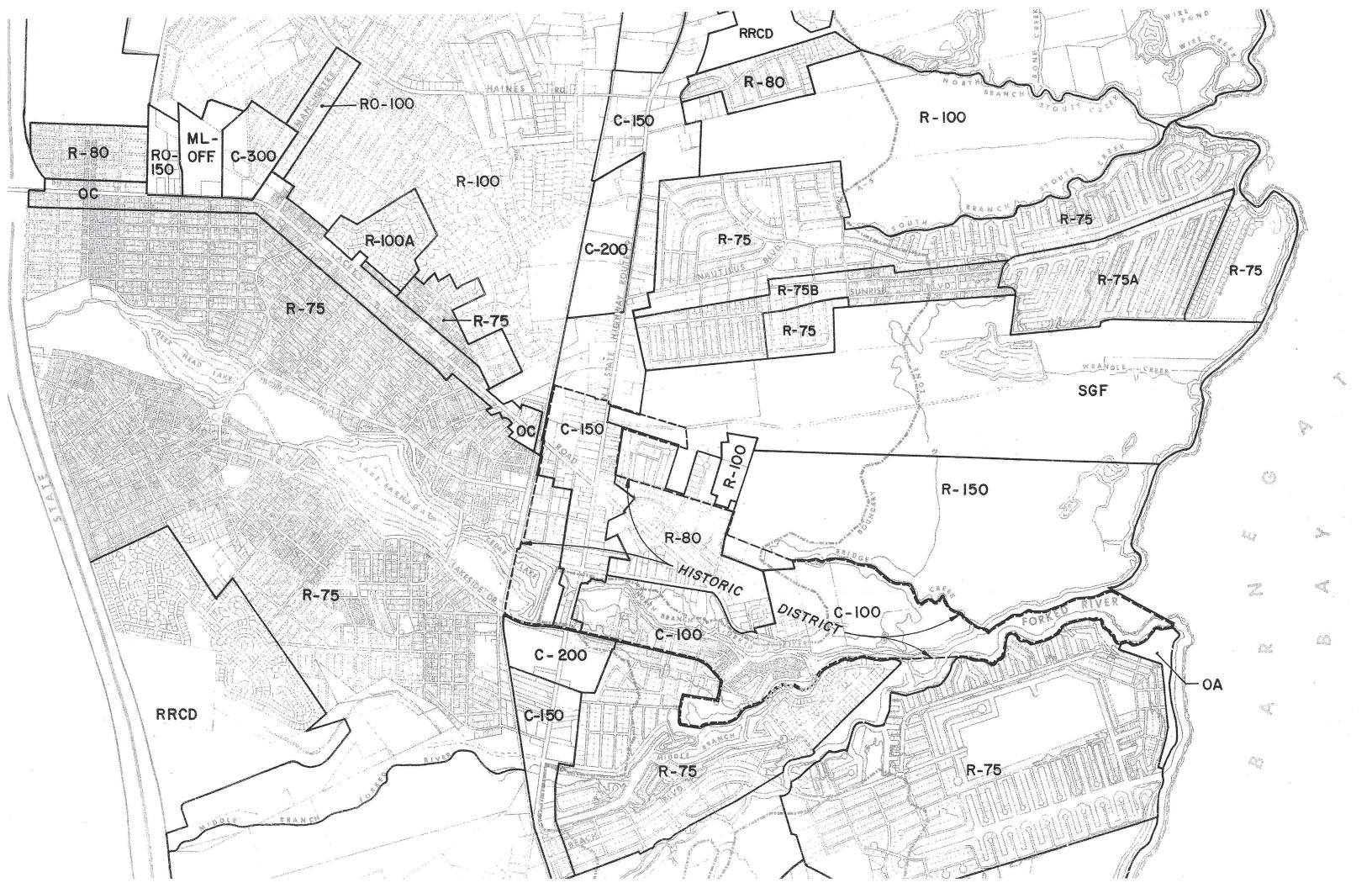
.

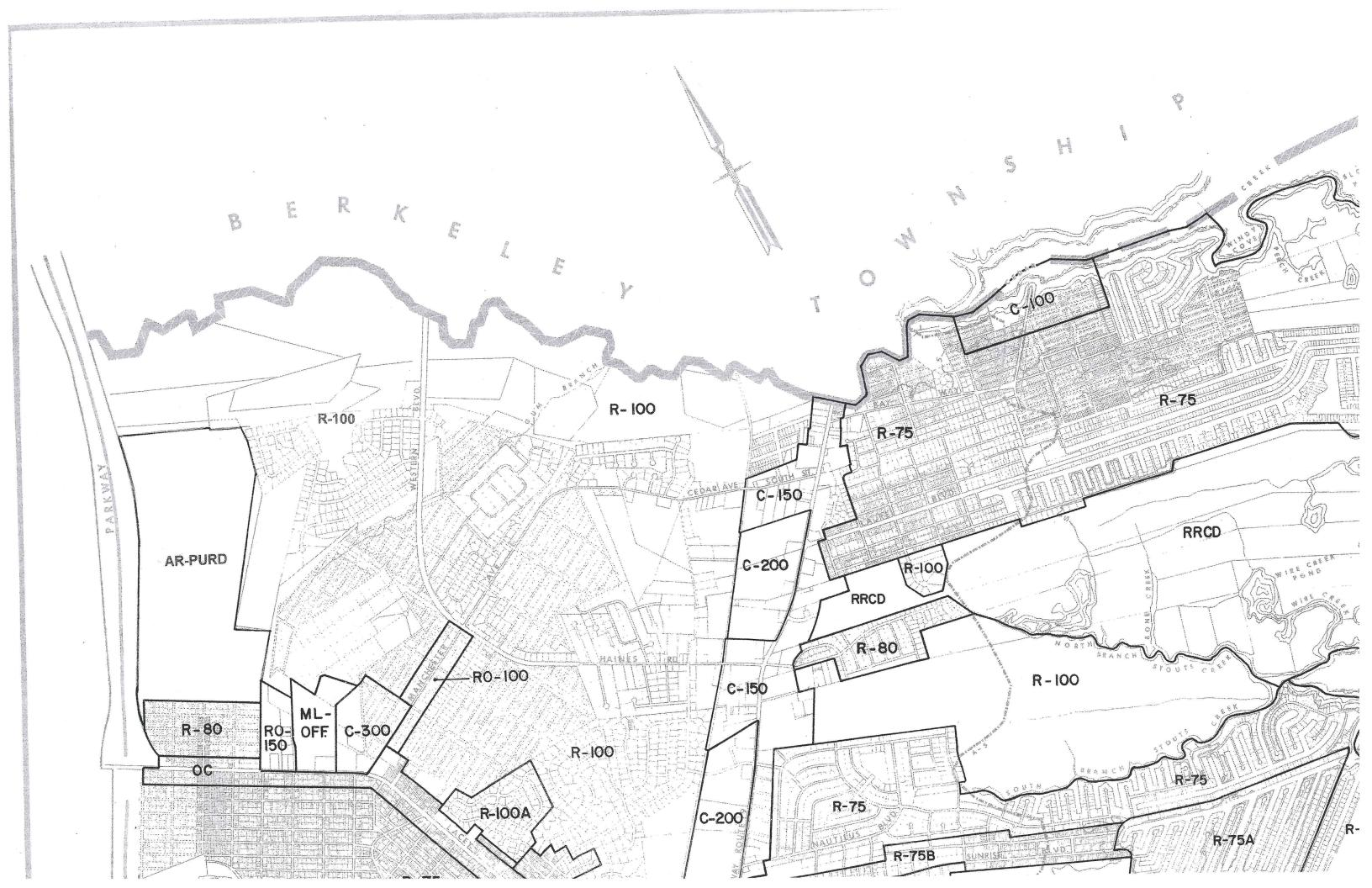
.

| C-10 | -75 999999999 0 0 | | |
|-------------------------------------|---|----------------------------------|--|
| | NG | M | AP |
| THROU | TOW JTY - N JULY 2000 GH DECEMBER DESIGNATIONS | IEW | JERSE |
| R-100 R-100A R-150 AR-PURD | RESIDENCE ZONE RESIDENCE ZONE RURAL ZONE AGE RESTRICTED PLANNED UNIT RESIDENTIAL ZONE | C-100 C-150 C-200 C-300 | MARINE COMMERCIAL ZONE HIGHWAY BUISNESS ZONE LIMITED BUISNESS LIMITED BUISNESS ZONE |
| R0-100 | RESIDENTIAL AND OFFICE PARK ZONE | ML-OFF | MUNICIPAL LAND OFFICE |

RESIDENTIAL AND OFFICE PARK ZONE R0-150

STATE GAME FARM PROPERTY SGF





335 Attachment 6

Schedule A Zone Descriptions Township of Lacey [Added 7-23-1998 by Ord. No. 98-24]

R-100 RESIDENCE ZONE [Amended 5-27-1999 by Ord. No. 99-16; 10-12-2000 by Ord. No. 00-50; 7-12-2001 by Ord. No. 01-43; 12-29-2015 by Ord. No. 2015-14] Tract 1: North of Lacey/West of Route 9

| Blocks | Lots |
|-------------------------|--------------------------|
| 852 | 1 through 3 |
| 853 through 858 | All |
| 859 | 10 through 13 |
| 1601 | 9 through 12.01 |
| 1602 | All |
| 1603 | 1.03 ¹ |
| 1603.01 and 1603.02 | All |
| 1626 | All |
| 1631 through 1631.04 | All |
| 1631.05 | All except 35 through 51 |
| 1631.06 through 1631.08 | All |
| 1631.10 through 1631.14 | All |
| 1631.18 | All |
| 1633 through 1633.04 | All |
| 1634 through 1634.09 | All |
| 1634.11 | All |
| 1635 and 1636 | All |
| 1640 through 1640.07 | All |
| 1655 | 1 through 10 |
| 1656 through 1663 | All |
| 1670 and 1670.01 | All |
| 1671 through 1677 | All |
| 1680 and 1681 | All |
| 1688 through 1691 | All |
| 1692.01 | All |
| 1698 and 1699 | All |
| 1702 through 1710 | All |
| 1713 | All |
| 1716.01 | All |
| 1717 and 1717.01 | All |
| 1718 and 1718.01 | All |
| 1721 and 1721.01 | All |

¹Editor's Note: A portion of this lot is now included in the OC Office -- Commercial District per Ord. No. 99-35, adopted 10-14-1999.

| Blocks | Lots | |
|--|--|--|
| 1722 through 1724.02 | All | |
| 1725 through 1727.01 | All | |
| 1728 and 1728.01 | All | |
| 1729 through 1740 | All | |
| 1741 through 1741.02 | All | |
| 1742 through 1742.02 | All | |
| 1745 through 1748 | All | |
| 1748.02 1751 through 1755 | All All | |
| 1751 through 1755 1756 through 1756 02 | All | |
| 1756 through 1756.02 1757 through 1770.01 | All | |
| 1774 and 1775 | All | |
| 1776.01 and 1776.02 | All | |
| 1779 | All | |
| 1779 1780.01 through 1780.04 | All | |
| 1831 through 1836 | All | |
| 1831.01 | All | |
| 1900 and 1900.01 | All | |
| 1901 | All except 21 and 23 | |
| 1901.03 through 1901.16 | All | |
| Tract 2: Maple Road, Lano | | |
| • | | |
| Blocks | Lots | |
| 630.04 | All | |
| Tract 3: Murray Grove | | |
| Blocks | Lots | |
| 520 | All south of the north branch of Stouts Creek, except 2 through | |
| 500 | 2.02, 3 and 9 through 9.02 All | |
| Tract 4: Jones Road | | |
| Blocks | Lots | |
| 315 | 33, 33.01, 35 and 36 | |
| | | |

R-100A RESIDENCE ZONE [Amended 7-12-2001 by Ord. No. 01-43]

Blocks

1626.01 1626.02 through 1626.05 1631.05 1619

All except 35, 36 and 37 All 35 through 51 43 through 45

Lots

R-75 RESIDENCE ZONE [Amended 10-12-2000 by Ord. No. 00-50; 7-12-2001 by Ord. No. 01-42; 12-29-2015 by Ord. No. 2015-14] **Tract 1: Barnegat Pines North**

| Blocks | Lots |
|-------------------------|---------------|
| 273 through 275 | All |
| 277 and 278 | All |
| 1400 through 1411 | All |
| 1413 | All |
| 1414 | 11 through 26 |
| 1415 through 1426 | All |
| 1427 | 14 through 34 |
| 1428 | 17 through 35 |
| 1429 through 1445 | All |
| 1448 through 1463 | All |
| 1466 through 1484 | All |
| 1488 through 1522 | All |
| 1525 | All |
| 1528 through 1548 | All |
| 1551 through 1567 | All |
| 1570 through 1581 | All |
| 1584 through 1590 | All |
| 1616.01 through 1616.03 | All |
| 1901 | 21 and 23 |

Tract 2: Barnegat Pines South

| Lots |
|----------------------------|
| All |
| All |
| All |
| All north of Middle Branch |
| All |
| All |
| All |
| |

1152 through 1159

All

Tract 2: Barnegat Pines South (continued)

| Blocks | Lots |
|-------------------|------|
| 1161 through 1171 | All |
| 1173 through 1178 | All |
| 1180 through 1194 | All |
| 1196 through 1201 | All |
| 1203 through 1209 | All |
| 1211 through 1216 | All |
| 1221 through 1231 | All |
| 1241 through 1251 | All |
| 1261 through 1277 | All |
| 1281 through 1288 | All |
| 1290 through 1327 | All |
| 1330 through 1353 | All |
| 1355 through 1376 | All |
| 1379 through 1390 | All |

Tract 3: Sunrise and Riviera

Blocks

320 All except 1 through 33 All except 1 through 84 321 All except 1 through 24 330 338 All 343 through 345 All All except 1 through 21 353 354 All except 1 through 18 400 through 404 All 420 All 3.01 through 3.12 421 422 through 437 All All except 18 through 28 438 439 All except 6 through 10 484 through 487 All 500.01 and 500.02 All

Tract 4: Forked River Beach and Hollywood Boulevard

Blocks

| 100 |
|-----------------------|
| 101.01 through 101.12 |
| 102 through 102.04 |
| 103.02 |
| 104 through 104.02 |
| 105 |
| 109 |
| 114 through 131 |

Lots

Lots

| 21 through 21.06 |
|------------------|
| All |
| 2.06 and 2.07 |
| All |
| |

| 221.01 through 221.03 All | Blocks 133 through 137 139 through 214 218 through 220 221.01 through 221.03 | Lots All All All All |
|---------------------------|---|----------------------------------|
|---------------------------|---|----------------------------------|

Tract 5: Forked River Point, North Extension

| Blocks | Lots |
|-----------------------|------|
| 226.01 through 226.08 | All |
| 226.10 through 226.12 | All |
| 238 through 245 | All |
| 249 | All |
| 252 through 256 | All |
| 259 through 261 | All |

Tract 6: Lanoka Harbor

| Blocks | Lots |
|-----------------------|-----------------------|
| 630.03 | 1 through 11 |
| 740 | 1 through 28 |
| 741 through 744 | All |
| 745 | 1.01 through 1.09 |
| | 1.26 and 7 through 21 |
| 745.01 through 745.03 | All |
| 755 through 766.01 | All |
| 767.01 through 767.04 | All |
| 776 through 786 | All |
| 791 through 792.02 | All |
| 795 through 798 | All |
| 799 through 848 | All |
| 849 through 849.02 | All |
| 860 through 878.01 | All |
| 884 through 886 | All |
| 889 through 901 | All |
| 906 through 919 | All |
| 925 through 940 | All |
| 942 through 961 | All |

Tract 7: Adjacent to Adolphus Street

| Blocks | Lots |
|-------------------|--------------|
| 1604 through 1607 | All |
| 1609 | All |
| 1611 and 1612 | All |
| 1614 through 1616 | All |
| 1618 | All |
| 1619 | 1 through 25 |
| 1624 | All |

R-75A RESIDENCE ZONE

Tract 1: Sunrise Boulevard

| Blocks | Lots |
|-----------------|---------------|
| 362 through 370 | All |
| 371 | 1.01 and 1.02 |
| 372 through 375 | All |

R-75B RESIDENCE ZONE [Added 7-12-2001 by Ord. No. 01-42]

Blocks

Lots

| 320 321 322 through 329 330 331 332 through 337 339 through 342 351 through 352 353 354 355 through 361 438 439 | 1 through 33 1 through 84 All 1 through 24 All All All All All 1 through 21 1 through 18 All 18 through 28 6 through 10 |
|---|--|
| 439 | 6 through 10 |

R-80 RESIDENCE ZONE [Amended 2-10-2000 by Ord. No. 00-04; 6-28-2001 by Ord. No. 01-38; 1-24-2002 by Ord. No. 02-01]

Tract 1: Bayberry Village

| Blocks | Lots |
|--|--|
| 630 630.01 630.02 632 through 640 | 2.02, 2.03 and 3.01 2 All All |
| | |

Tract 2: Trenton Avenue

| Blocks | Lots |
|-------------------|------|
| 1852 through 1859 | All |
| 1862 through 1869 | All |

Blocks

Tract 3: Forked River Center

282 All except 3.01, 4, 8.01, 14.03, 16, 35, 36, 37 283 All 284 8 through 29 284.01 and 284.02 All 285 through 286 11 287 All except 1, 1.01, 1.02 315 19, 21, 22.01 through 22.04, 23, 32 and 34 315.01 through 315.04 All

R-150 RESIDENCE ZONE [Amended 6-28-2001 by Ord. No. 01-38] Tract 1: Jones Road

| Blocks | Lots |
|--------|------------------|
| 282 | 4 and 16 |
| 315 | 37 |
| 291 | 1 |
| 287 | 1, 1.01 and 1.02 |

Lots

RRCD RESIDENTIAL RETIREMENT CLUSTER DEVELOPMENT ZONE

Tract 1: Pheasant Run

| Blocks | Lots |
|-------------------------|------|
| 1024.01 and 1024.02 | All |
| 1024.04 through 1024.15 | All |

Tract 2: Lanoka Harbor

| Blocks | Lots |
|--------|----------------------------------|
| 630 | 4 and 8 |
| 520 | All north of the north branch of |
| | Stouts Creek |

LACEY TOWNSHIP HISTORIC DISTRICT

| Blocks | Lots |
|--------------------|------------------------|
| 226 | 16 |
| 229 and 230 | All |
| 232 through 237 | All |
| 246 through 248.02 | All |
| 257 and 258 | All |
| 262 and 263 | All |
| 265 through 292 | All |
| 314 | 1 through 22 |
| 315 | 1 through 18 and 24.01 |

A-RPURD AGE-RESTRICTED PLANNED UNIT RESIDENTIAL DEVELOPMENT [Added 7-27-2000 by Ord. No. 00-40]

| Blocks | | Lots |
|--------|------------------------------|------|
| 1901 | C-100 MARINE COMMERCIAL ZONE | 18 |
| | Tract 1: Oyster Creek | |
| Blocks | | Lots |

100 20 and 20.01

Tract 2: Forked River

| Blocks | Lots |
|-----------------|------------------------|
| 100 | 4 through 6 |
| 109 | 2.02, 2.04, 2.05 and 3 |
| 230 | 1, 18 through 30 |
| 232 through 237 | All |
| 246 through 248 | All |
| 257 and 258 | All |
| 262 through 270 | All |
| 271 | All except 2 through 8 |
| 287 | 7.11, 12 and 13 |
| 288 through 290 | All |
| 291 | All except 1 |
| 292 | 1 |
| | |

Tract 3: Cedar Creek

| Blocks | Lots |
|-----------------|------|
| 887 through 888 | All |
| 902 through 905 | All |
| 920 through 922 | All |
| | |

C-150 HIGHWAY BUSINESS ZONE [Amended 2-10-2000 by Ord. No. 00-04; 1-24-2002 by Ord. No. 02-01; 2-26-2004 by Ord. No. 2004-04] Tract 1: South of Lakeside Drive

| Blocks | Lots |
|--|---|
| 109 110 through 113 221.02 225 226 | 1.01 All 9, 9.01, 44 1 through 14.01 4, 6 through 8, 9.01, 9.02 |
| 226.08 | 17 and 18 27 |

Tract 2: Lacey Road to Lakeside Drive

| Blocks | Lots |
|--------|------------------------------------|
| 229 | 1, 9 through 20, 21.01, 23 through |
| 230 | 25, 32, 35 and 36 2 through 17 |

| Tract 2: Lacey Road to Lakeside Drive (continued) | | |
|---|-------------------------------------|--|
| Blocks | Lots | |
| 271 272 276 279 through 281 | 2 through 8 All All All | |
| 282 | 1 through 13, 3.01, 8.01, 14.03, 32 | |

Tract 3: North of Lacey Road

| Blocks | Lots |
|---------------|--------------------------------------|
| 284 | 1.01 and 2.01 |
| 314 | All |
| 315 | 1 through 13, 15 through 18 24.01 |
| 319 | 1 through 10 |
| 400 | 1.17 |
| 409.01 | 6 through 14 |
| 411 | 1 |
| 412 | 1, 5 through 10 |
| 413 | 1 through 5 |
| 414 | 1 through 12 |
| 415 | 1 through 14 |
| 416 | 1 through 14 |
| 417 | 1 through 4 |
| 420 | 17.04 and 18 |
| 421 | 1, 2 and 4 |
| 519 | All |
| 520 | 2 through 2.02, 3 and 4 |
| (a a | 9 through 9.02 |
| 629 | 1, 2, 3, 11, 12 |
| 630 | 2.01, 7.01 through 7.03, 6 |
| (20.01 | 17 and 18 |
| 630.01 739 | 1 0 through 10 10 |
| 739 | 9 through 19.10 29.01 |
| 744.01 | 29.01 |
| 745 | All except 7 through 21 |
| 852 | All |
| 859 | 4 through 9 |
| 860 | 1 through 7, 11 through 14 |
| 861 | 1 through 26 |

C-200 LIMITED BUSINESS ZONE [Amended 2-26-2004 by Ord. No. 2004-04]

Tract 1: South of Lakeside Drive

| Blocks | Lots |
|--|--|
| 225 226 231 | 15 through 19 10 through 15.03 All |
| Tract 2: First Street | |
| Blocks | Lots |
| 409 409.01 | All 5 through 5.02 |
| Tract 3: North of Haines St | treet |
| Blocks | Lots |
| 629 739 | 4, 5, 6.01, 10 2.01 through 8 |
| C-300 LIMITED BUSINESS | ZONE |
| Tract 1: Lacey Road and Manches | ster Avenue |
| Blocks | Lots |
| 1651 and 1652 1665 through 1668 1837 | All All 1 through 3, and 11 |
| M-1 BUSINESS PARK ZONE | |
| Tract 1: Adjoining Power P | Plant |

BlocksLots1000 through 1002All1024All south of middle branch of the
Forked River

M-2 LIMITED INDUSTRIAL ZONE

Tract 1: North of Oyster Creek

Blocks

100 101 17, 7 through 16, 18 and 19

Lots

1

Lots

Lots

M-6 INDUSTRIAL ZONE [Amended 12-22-2009 by Ord. No. 2009-23; 8-9-2012 by Ord. No. 2012-21]

Blocks Lots 1001 All, except 4.02, 4.03, 4.04, 4.05 and 4.06

M-100 INDUSTRIAL ZONE [Added 12-22-2009 by Ord. No. 2009-23; amended 8-9-2012 by Ord. No. 2012-21]

Blocks

1001

4.02, 4.03, 4.04, 4.05 and 4.06

STATE GAME FARM PROPERTY

Blocks

315 14, 29, 30, 38 through 42

OC OFFICE-COMMERCIAL ZONE [Amended 5 27-1999 by Ord. No. 99-16; 10-14-1999 by Ord. No. 99-35] Tract 1: South of Lacey Road

Blocks Lots 1412 All 1 through 6.01, 28 through 36 1414 1 through 13, 35 through 45 1 through 4, 5.01, 15 and 16 1427 1428 1446 and 1447 All 1464 and 1465 All 1485 through 1487 All 1523 and 1524 All 1526 and 1527 All 1549 and 1550 All 1568 and 1569 All 1582 and 1583 All

Tract 2: North of Lacey Road

| Blocks | Lots |
|-------------------|------------------------------|
| 1601 | 1 through 3, 5 through 7 |
| 1603 | A portion of 1.03, 1.04 |
| 1604 | 20.01 |
| 1608 | All |
| 1610 | All |
| 1613 | All |
| 617 | All |
| 1621 | All |
| 1623 | All |
| 1625 | All |
| 1626.01 | 35 through 37 |
| 1626.06 | All |
| 1627 through 1629 | All |
| 1653 through 1654 | All |
| 1655 | 16 through 25, 31 through 51 |
| 1851 | All |
| 1860 and 1861 | All |
| 1870 | All |

RO-100 RESIDENTIAL/OFFICE ZONE

Tract 1: Manchester Avenue

| Blocks | Lots |
|---------------|------|
| 1664 | All |
| 1678 and 1679 | All |
| 1700 and 1701 | All |

RO-150 RESIDENTIAL/OFFICE ZONE [Amended 4-10-2014 by Ord. No. 2014-06; 10-22-2015 by Ord. No. 2015-11]

| Blocks | Lots |
|---------|----------|
| 1837 | 10 |
| 1837.01 | 1 and 2 |
| 1837.01 | p/o 8.03 |

ML OFFICE ZONE

Tract 1: Municipal Lane

| Blocks | Lots |
|--------|---------|
| 1837 | 4 and 5 |

AH-10R ZONE [Added 4-10-2014 by Ord. No. 2014-06; amended 10-22-2015 by Ord. No. 2015-11]

Blocks

1837 1837.01

Lots

8.05 3.01, 4.01, p/o 8.03 and 8.04